
## Memorial Park

A roading project to remember those who served at war Term 4 2013



The following 10 captioned images are from the LEARNZ *Memorial Park* Field Trip for Term 4, 2013 based in Wellington.




www.learnz.org.nz


## **Areas covered by the Background Pages**








New Zealand Roads Memorial Park; Not just a roading project The First World War and New Zealand's Involvement







The History of Mount Cook/Pukeahu
The National War Memorial Park
The Benefits of New Zealand Memorial Park







Memorial Park Construction
Building a Safe Tunnel
Managing the Impacts on People and the
Environment



New Zealand's people and economy rely on roads. Imagine how difficult life would be without a well maintained network of roads. The state highway network is one of New Zealand's most valuable assets, and is worth \$23 billion. This is part of State Highway 1 running through Auckland. Image: Public Domain.



The Memorial Park project in Wellington will not only improve traffic flow but it will also provide a National War Memorial Park above the new Buckle Street underpass.

Image: NZTA.



The National War Memorial Park is being built for the 100th anniversary of the First World War that was fought from 1914 to 1918. All over the world, countries are making plans to remember what happened to their people in that war.

Image: Public Domain.




The new Memorial Park will open on Anzac Day 2015. Anzac Day is named after the ANZACs – the men of the Australian and New Zealand Army Corps who fought in the battle at Gallipoli in Turkey during the First World War.

Image: Public Domain.



Memorial Park will be built at the National War Memorial site in Mount Cook/Pukeahu. Māori lived in this area long before European settlement, Pukeahu means sacred hill. The military built army and police barracks here along with prisons, so this area was seen as an important place for defence.

Image: Alexander Turnbull Library.



Anzac Day, 25 April 1932: 50,000 people stand in silence for the dedication of the Carillon on Mount Cook/Pukeahu. This area is now divided by a road so Buckle Street will be put underground. This will allow a new Memorial Park to be built to provide space for people to gather to commemorate those who served at war.

Image: Alexander Turnbull Library.



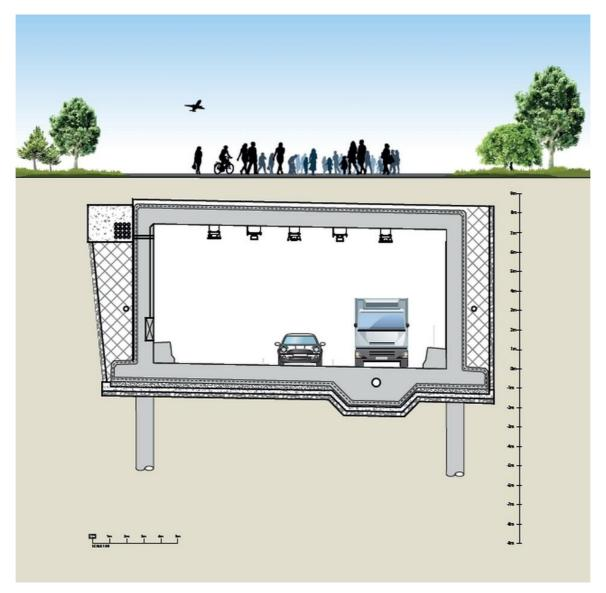
The new Memorial Park will provide green space for people to gather, easy access, improve traffic flow and improve safety for pedestrians and cyclists.

Image: NZTA



Underground water, gas, telecommunication and electricity lines needed to be moved before excavation could begin on the Buckle Street underpass.

Image: NZTA.



The tunnel for Buckle Street is being constructed as a concrete box in a trench and is known as a 'cut and cover' project. It is not being burrowed through rock.

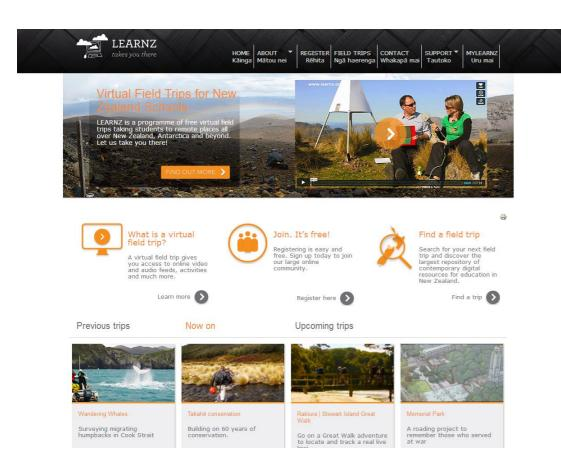
Image: NZTA.



Before a project of this size can go ahead it must meet certain rules that are in place to reduce the impact of construction on people and the environment. In this photo you can see a noise wall being built alongside Mount Cook School to reduce the impact of noise from the construction site. Image: NZTA.

## Enrol your class at

www.learnz.org.nz



To find out more go to <a href="https://www.learnz.org.nz">www.learnz.org.nz</a>
Or call the teacher free phone 0800 22 55 53

- Videos
   There a number of videos from each day.
- Diaries
   Each day a diary is written for all enrolled classes.
- Audioconferences
   Twice a day during the field trip students can ask questions of experts in the field.
  - Images
    There are hundreds of images
    that can be viewed and
    downloaded.